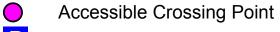
Traralgon Mobility Map





Accessible Parking

Accessible Toilet

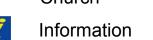
ATM

Bus Stop

BBQ

CFA

Church



Library

No Footpath

+

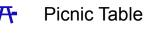
Medical Centre



Pedestrian Crossing



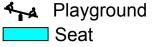
Pharmacy



Police Station



Service Station





Traffic Lights



Supermarket

Telephone













DISCLAIMER: Information correct at time of site mapping. The makers / publishers of this map do not accept responsibility for inaccuracy, omissions, incorrect information or any action taken as a result of this map. Map developed February 2015. Icons indicate accessible elements within the vicinity of this icon.